

Spatializing the Métis Historical Database using Google Maps API

Jon Corbett, James Love, Mike Evans and the BC Métis Mapping Initiative Project UBC Okanagan



Participation...

"Participation has become virtually mandatory in development (including research) projects, programmes and policies."

(Cornwall et al., 2001 p. 1).

Participation...

- Yet there are major challenges to realizing this participation especially in dispersed communities
- The Métis in British Columbia are an excellent example of a dispersed community...

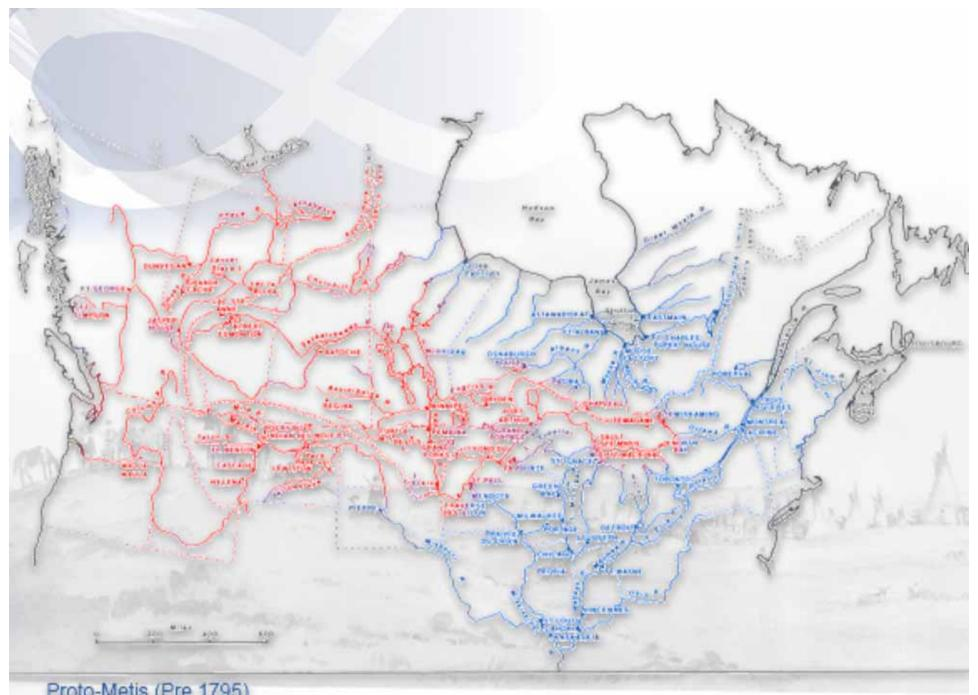


Fig. 66. Métis camp and hunters. ROM946.15.70; CRIV-69.

COURTESY ROYAL ONTARIO MUSEUM,

Métis Nation of B.C.

"The patterns of Métis occupancy were directly related to trade economics and infrastructure of the fur geography - those of rivers and mountains."



Proto-Metis (Pre 1795)
Metis (1795) on) hunters. Rom946.15.70; cn1V-69.

COURTEST ROYAL ONTARIO MUSEUM,



Research objectives

- To understand the historic patterns of Métis settlement and occupancy in BC
- To support Métis people and communities in understanding and documenting the past and present
- To pro-actively engage Métis people and communities in the processes of historical research

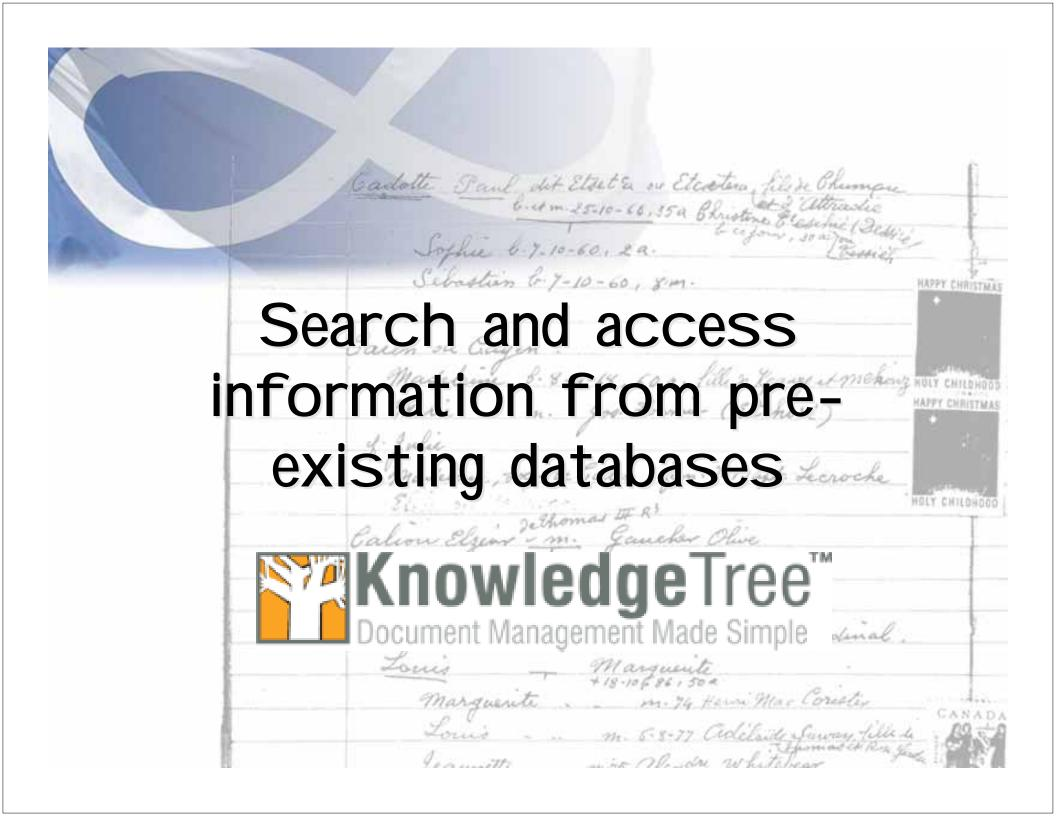
Project aim...

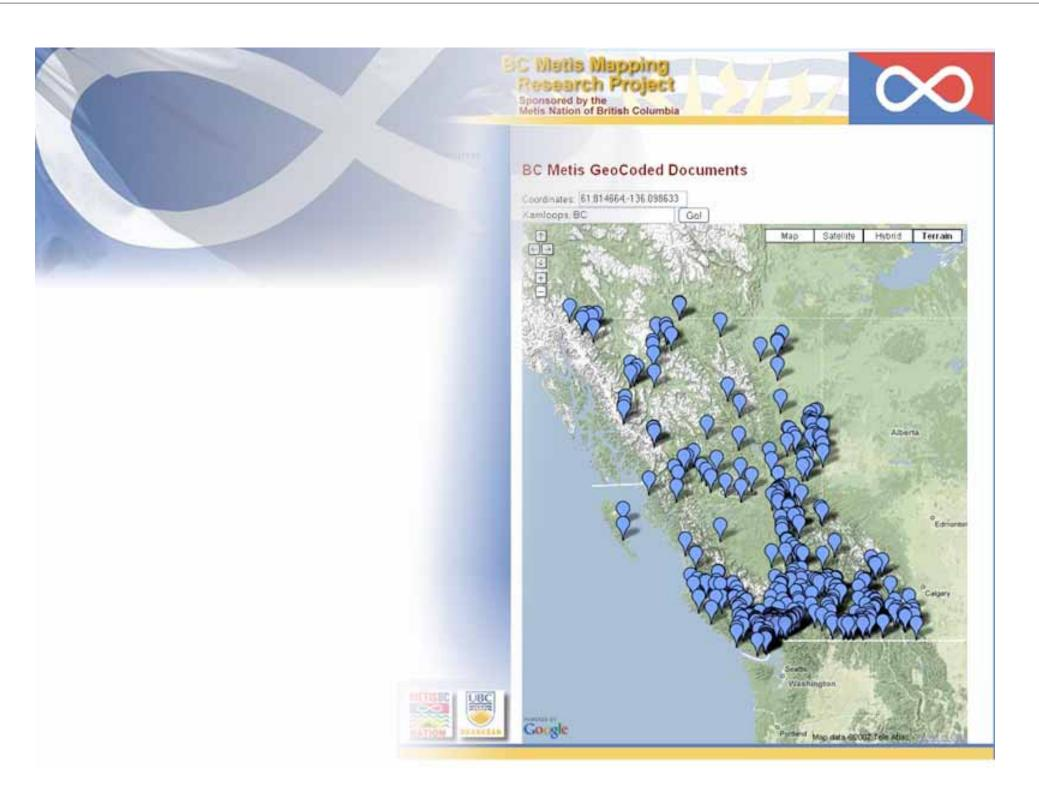
"Develop the capacity to create and share historic and present-day Métis BC community information using Google Maps"

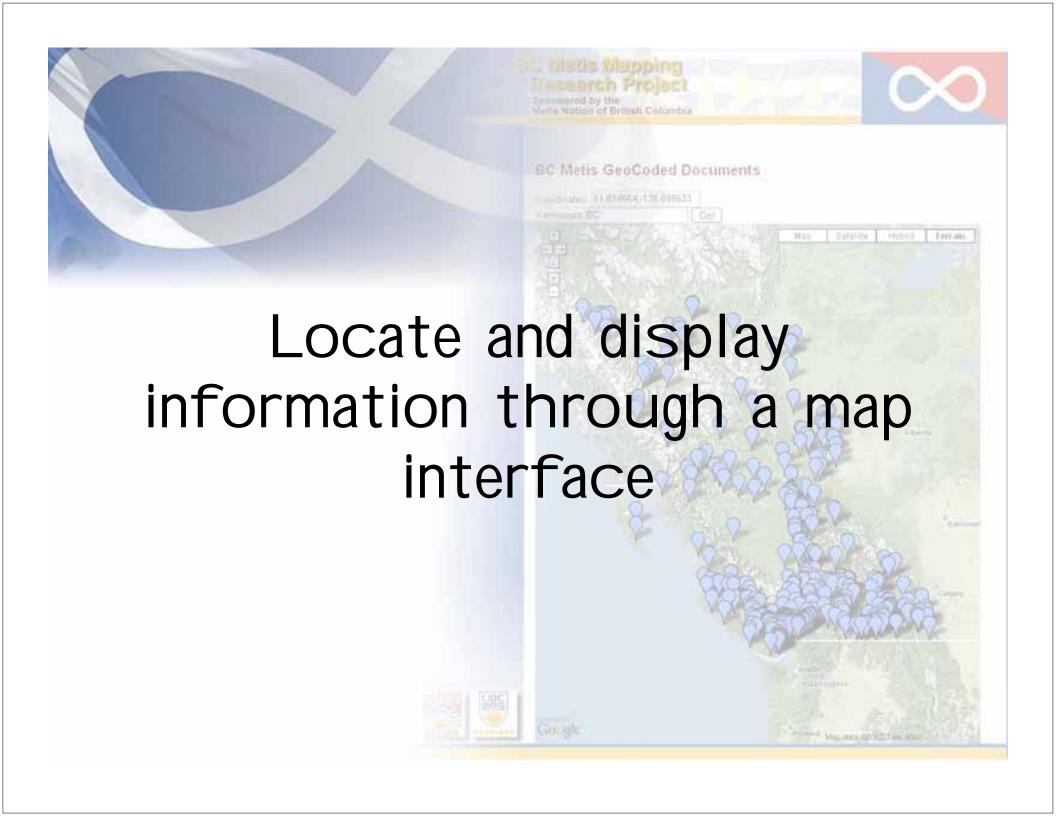
Project objectives...

- Search and access information from pre-existing non-spatial web-based databases
- Locate and display this information through a map interface
- Geo-locate and upload community members' materials including digital video and images

Cadotte Paul dit Etset a ou Etcottera, filise Chumpu but m. 25-10-66, 35 a Christine & eschie telestic Sebastien 6.7-10-60, 8m. HAPPY CHRISTMAS Caien ou Cayen Madeleine 8.8-4-68, 60 a. fill & Kpange et mekonz HOLY CHILDHO Marie m. gos. Fourier (Etcho'é) HAPPY CHRISTM of Julie Marteleine, Joeur de Caien, fem. de Bapt. Lecroche Calion Elgen m. Gancher Olive HOLY CHILDHOOD adolphe 6.19-5-94, 14m. el Grand Batars Cambell on Campbell Louis, dit Cardinal Marquente + 18-10 6 86, 50 a marquente . . m. 74 Havri Mac Corester .. m. 6.8-77 adelaide Suway fille to Jeametti wint Mondre when







Research Project Sponsored by the Metis Nation of British Columbia



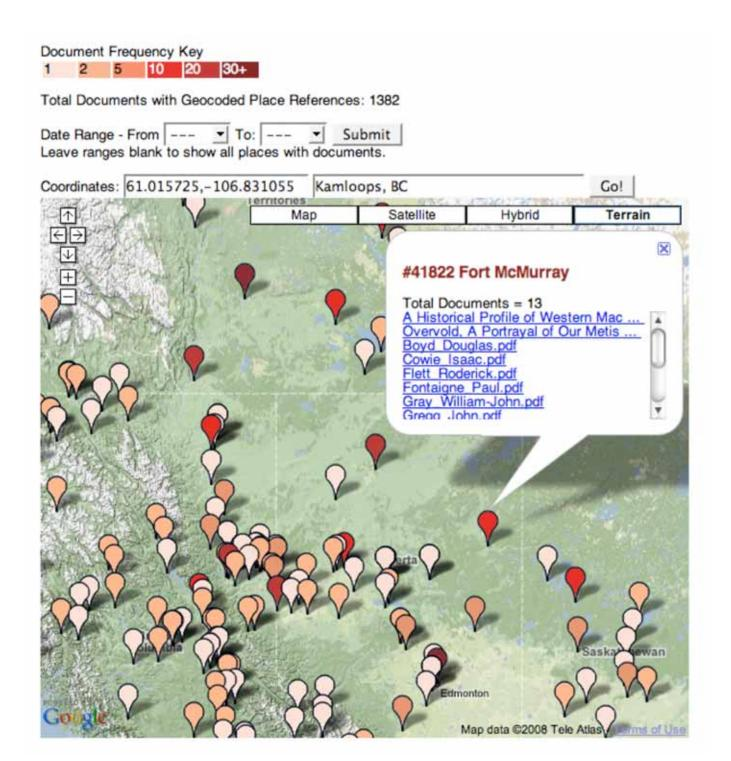
Harvester: ZR1 - Harvest Area 1









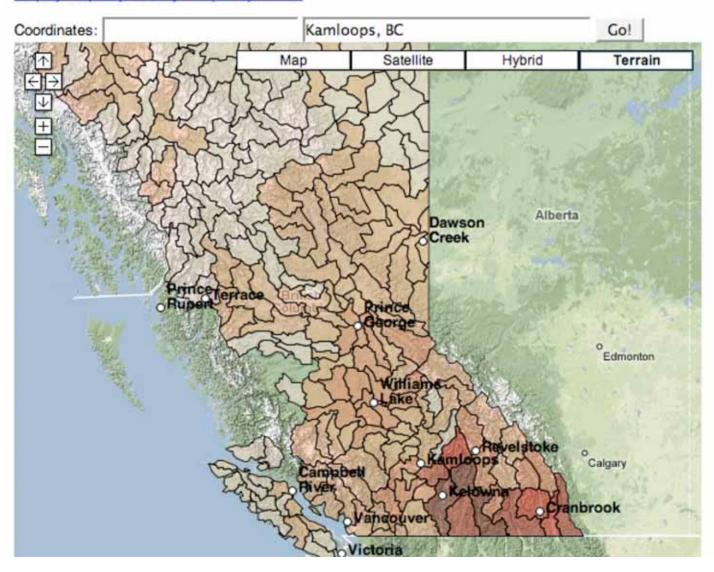


Harvest Areas per Watershed

1 2 5 10 15 20

MC1 | MC2 | ME1 | ME2 | ME3 | ME4 | PH1 | PH2 | PH3 | PH4 | ZR1 | ZR2 | ZR3 | ZR4 | ZR5 | ZR6 | ZR7 | ZR8 | ZR9 | ALL

Display Map Adjusted by Frequency of Use

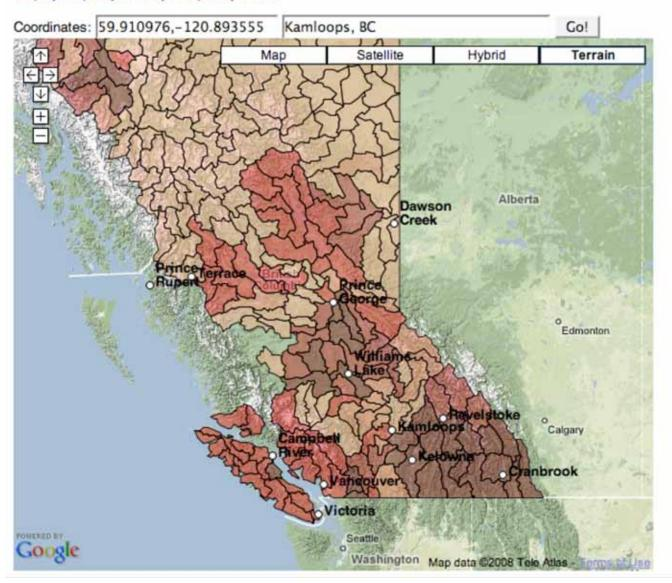


Harvest Area (Adjusted for Frequency of Use) per Watershed

<=1 >1 >5 >10 >15 >20

MC1 | MC2 | ME1 | ME2 | ME3 | ME4 | PH1 | PH2 | PH3 | PH4 | ZR1 | ZR2 | ZR3 | ZR4 | ZR5 | ZR6 | ZR7 | ZR8 | ZR9 | ALL

Display Map Adjusted by Frequency of Use



Harvest Areas per Watershed

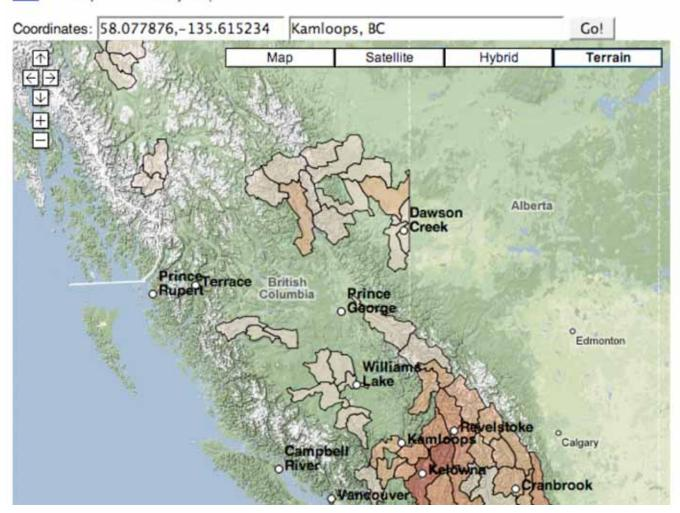
10 15 20

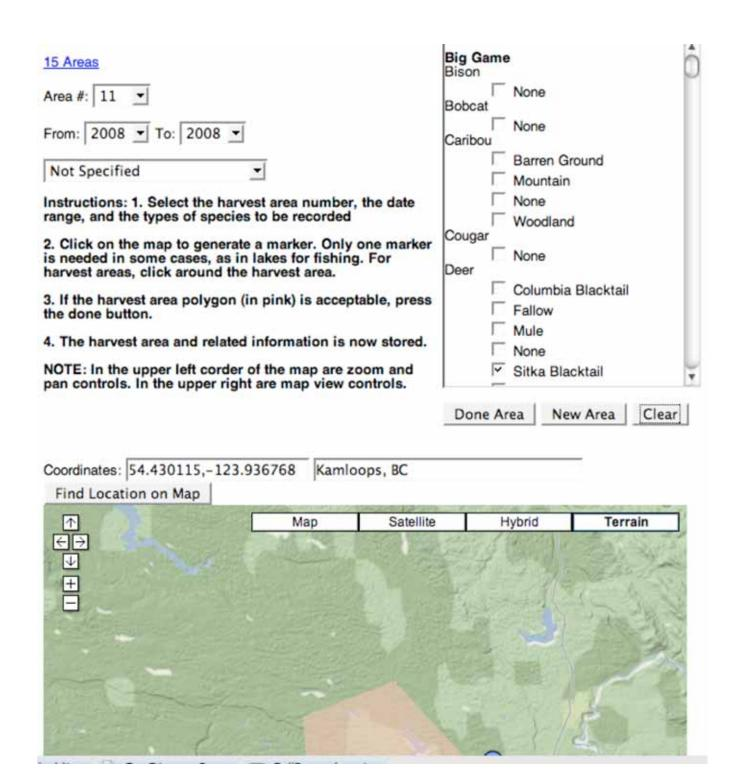
MC1 | MC2 | ME1 | ME2 | ME3 | ME4 | PH1 | PH2 | PH3 | PH4 | ZR1 | ZR2 | ZR3 | ZR4 | ZR5 | ZR6 | ZR7 | ZR8 | ZR9 | ALL

Display Map Adjusted by Frequency of Use

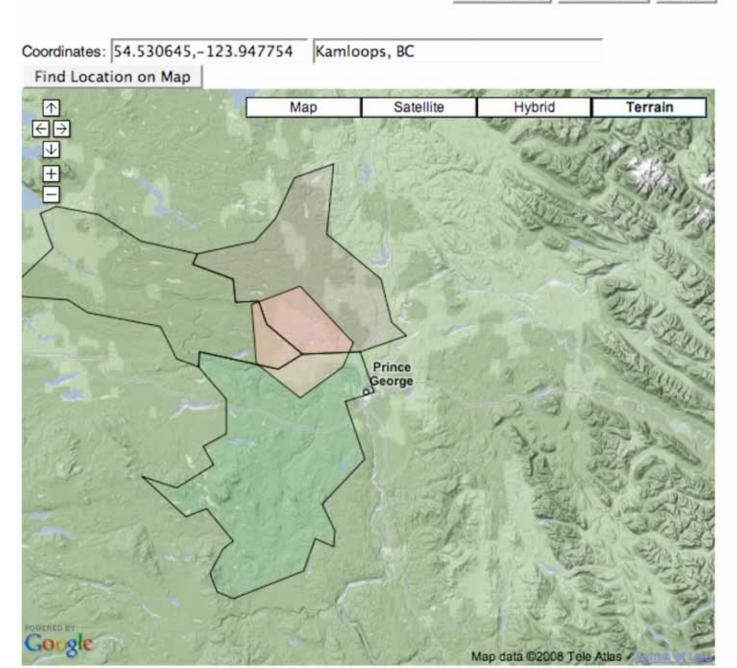
Family Relationships

ME3 - Parent I ZR9 - Grandparent I Family Map









Harvest Areas per Watershed

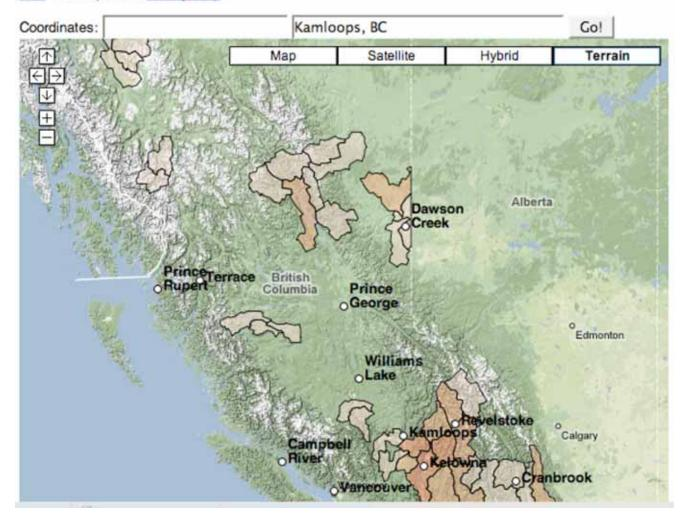
10 15 20

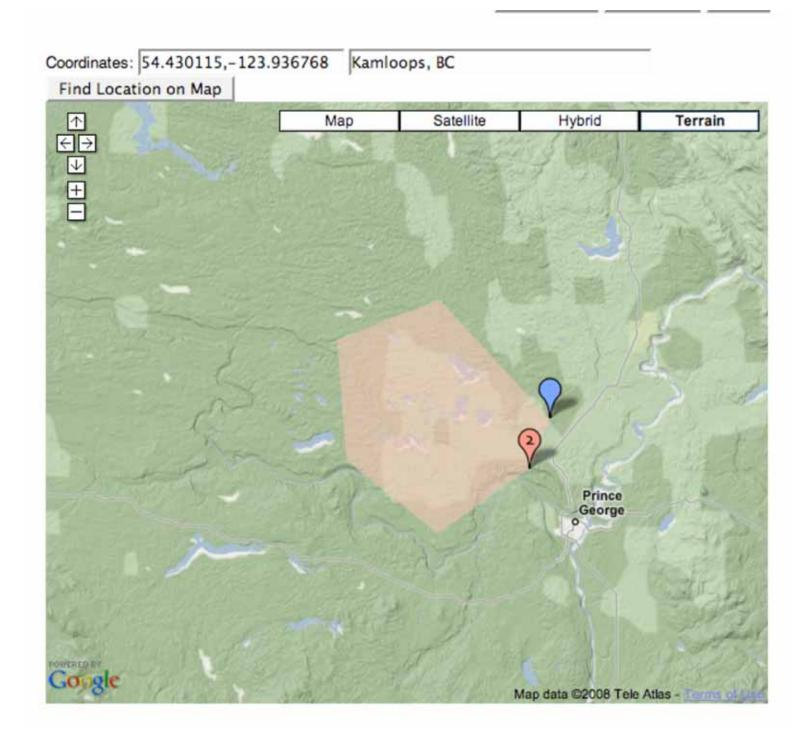
MC1 | MC2 | ME1 | ME2 | ME3 | ME4 | PH1 | PH2 | PH3 | PH4 | ZR1 | ZR2 | ZR3 | ZR4 | ZR5 | ZR6 | ZR7 | ZR8 | ZR9 | ALL

Display Map Adjusted by Frequency of Use

Family Relationships ME3 - Parent I

ZR9 - Grandparent | Family Map





Project process & product...

- Still a work in process
- Hope to have an operational site by the end of March
- Continue to improve the implementation and deployment of the concept...



Thank you!

Jon Corbett, James Love, Mike Evans and the BC Métis Mapping Initiative Project UBC Okanagan